

Ko Samui

Surat Thani • Chumphon Ranong

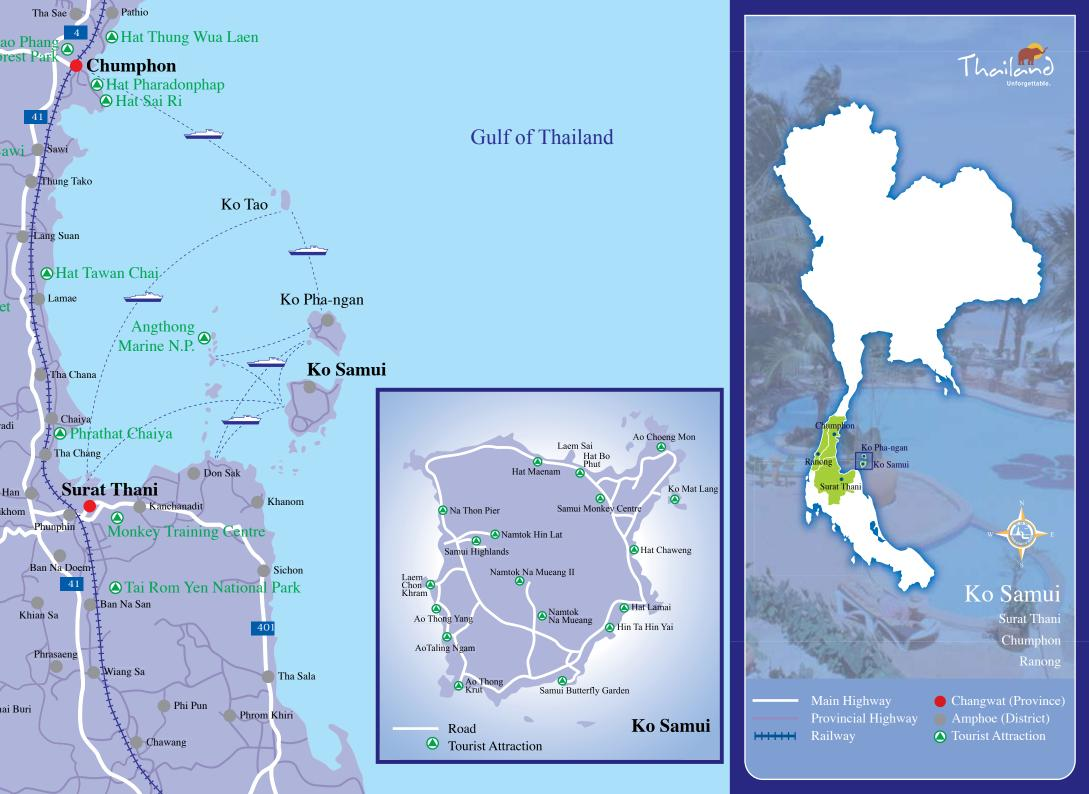




Contents

Ko Samui	
Surat Thani	20
Chumphon	20
Ranong	32









Ko Samui is Thailand's third largest island at 247 sq. km., and during the last decade it has become one of Southeast Asia's premier tourist destinations.

Samui sits snugly in the Gulf of Thailand, surrounded by other island gems like Ko Pha-ngan and Ko Tao, and is located 84 km. east of Surat Thani, the provincial capital on the mainland. With soft sandy beaches shaded by towering palms, delicious fresh seafood and a vibrant nightlife, Samui has a magical formula that seems to cast its spell on everyone. Many visitors are content to laze their days away on the beach, soaking up the sun and cooling off in the turquoise waters, but for action enthusiasts there are plenty of choices like diving and snorkelling, windsurfing and paragliding, beach volleyball, off-road driving, and other similar activities.

One of the island's most appealing features is the loop road, which makes a 50 km. circuit around the island, giving a glimpse of superb beaches on the north, east and west coasts. It runs past sleepy fishing villages and through seas of coconut palms, passing Samui's most impressive waterfall and tempting turn-offs into the highlands along the way. Other attractions on or near the road include a butterfly garden, a snake show, a monkey training centre, and health spas dedicated to pampering the body.

There is plenty on Samui to keep even the most jaded travel-

Hat Rin, Ko Pha-ngan

Hat Lamai

Ko Samui

With soft sandy beaches shaded by towering palms, delicious fresh seafood and a vibrant nightlife, Samui has a magical formula that seems to cast its spell on everyone.





Ao Muang, Ko Tao

ler happy for a week or two, but for anyone spending even a few days here, an opportunity not to be missed is a trip to the emerald islands of the Mu Ko Angthong National Marine Park, which offers another perspective of a tropical paradise.

Beaches

Hat Chaweng

Situated on Samui's east coast, this is the island's longest and most beautiful beach, a 6-km. strip of powder-soft sand fronted by crystal-clear water. At Hat Chaweng, there is plenty of accommodation, ranging from five-star resorts to simple bamboo bungalows. In the day time, Hat Chaweng is the centre for water sports such as windsurfing and jet-skiing and also a great social scene at night, when the dance clubs pulsate to the latest rhythms.

Hat Lamai

Also on the east coast, just south of Hat Chaweng, the playful waters of Hat Lamai always attracts surfers, as they run a little deeper than any other beaches in Ko Samui. Behind the beach

Hat Chaweng

Hat Lamai

are several spas where visitors can treat themselves to an herbal sauna, a relaxing Thai massage, or even a mud facial.

Hat Maenam, Hat Bophut and Hat Bang Rak

These are all located along the north coast, and are ideal places for those who want to get away from it all. Bang Rak is often called "Big Buddha Beach" because of the huge Buddha image at the eastern end of the beach (particularly impressive at sunset.)

South and West Coast Beaches

On the south and west coasts are very isolated beaches not linked by the island's ring road, yet access is easy enough for those in search of tranquility. At Laem Set in the south, the sea is too shallow for swimming. However, the huge smooth boulders on the beach and the coconut palms leaning over at impossible angles make it look spectacular. In the island's southwest, Hat Taling Ngam may not be quite as perfect as Hat Chaweng, but has a long strip of sand that is often deserted and makes an ideal spot for a beach ramble. At the northern end of the bay, the luxurious Ban Taling Ngam Resort has several swimming pools and villas set on a hill with great views of the beach.

Hat Bang Rak





Ao Thien Ok, Ko Tao

Sports

With such clear waters and an abundance of marine life, water sports are very popular on Samui, and the hottest one is diving. Around a dozen dive companies based on the island offer a chance for experienced divers to join them and for beginners to learn how to dive, which can be arranged through the hotels and bungalows. If diving sounds too challenging, then snorkelling is your second choice. Join a trip to one of the nearby coral reefs, put on a mask, a snorkel and fins, then go floating above the reefs and discover colourful fish. For those who would rather keep their head above water, then maybe sea kayaking is the sport for them. Once they have mastered how to propel this small light craft, they can explore the shoreline in perfect peace. For more thrills, try windsurfing, jet-skiing or paragliding, and feel the tropical breeze. For those who are watershy, just hang around the beach in the evening and join in one of the spontaneous games of beach volleyball, or even Takro, a traditional Thai take on the game, using feet, elbows and shoulders. If exploring the island's interior sounds like fun, hire a 4WD vehicle and try off-road driving on the bumpy trails leading to the highlands.

Hat Chaweng

Other Attractions

Hin Ta and Hin Yai

Meaning "Grandfather and Grandmother Rocks", these unusual rock formations were named after their similarity to sexual organs, and they are located at the south end of Hat Lamai. The site is one of Ko Samui's most photographed features.

Namtok Na Mueang

There are two levels to this attractive waterfall, which tumbles down out of the highlands. The nearest one to the road has about a 20-metre drop and a refreshing pool for relaxing. A steep side road leads to the higher level, which is even more impressive. Here, elephant treks are also possible.

Na Thon

This is the island's main town and port, situated on the west coast, and is constantly bustling with visitors arriving and departing. This is the place to go shopping for beach gear, extending visas or just watch the goings-on at the port from a street cafe.

Na Thon Samui Butterfly Garden



Set on a gentle slope in the southeast corner of the island, the garden contains a wide range of bright and unusual flowers. Up in the air flit hundreds of butterflies, creating a captivating environment beneath meshed nets. There is also a display of insects, moths and some beehives.

Snake Shows

For anyone fascinated by snakes, a visit to one of the island's snake shows is a must. The fearless handlers play with deadly species, and offer visitors the chance to get up close and touch their slithery skin.

Monkey Shows

The monkeys' famed ability as coconut collectors once formed the basis of Samui's economy. During the performance, all their skills are shown to ludicrous effect.

Shopping

There are plenty of shops behind Hat Chaweng where visitors can buy beachwear, and tailors will measure them and make up a suit or dress while they are relaxing on the beach. For those looking for souvenirs, there are so many options, ranging from colourful carved soaps to chopsticks and coasters made from local coconut wood. There are also several art shops selling reproductions of famous works of art at very reasonable prices.

Nearby Islands

Mu Ko Angthong National Marine Park

Situated about 35 km. west of Ko Samui, this archipelago of 42 islands fits everyone's image of a tropical paradise, with huge limestone rocks covered in virgin rainforest rising out of the

Monkey Training





Mu Ko Angthong National Marine Park

aquamarine waters. Most people come here for a day trip tour from Ko Samui, which is easy to organise. There is a fantastic viewpoint on Ko Wua Talap, just above the park headquarters, looking out over the uninhabited, pristine islands. Trips around the park usually include a visit to a delightful concealed lagoon on Ko Mae Ko, as well as the opportunity to paddle a sea kayak around the strange limestone formations. For more information, contact the National Park, Wildlife and Plant Conservation Department Tel. 0 2562 0760 or Mu Ko Angthong National Marine Park Tel. 0 7728 6025, 0 7728 6588, 0 7728 0222.

Website: www.dnp.go.th



Hat Rin, Ko Pha-ngan

Ko Pha-ngan

Just 20 km. north of Ko Samui and a short boat trip away, Ko Pha-ngan is a mountainous island ringed by secluded bays that offer ideal getaways. Its only town of any size, Thong Sala, has a bank, a post office, supermarket and shops selling beach equipment and souvenirs. Many of its beautiful beaches are accessible only by boat, though pick-up trucks and motorbikes also ply the island's rough roads. Its most famous beach is Hat Rin, in the southeast corner of the island, which is the location for the world-famous full moon parties that attract thousands of visitors each month to dance the night away on the beach. The island's most picturesque beach is Thong Nai Pan, a double bay in the northeast of the island, which has good swimming and snorkelling, as well as the island's most comfortable accommodation. A little south of Thong Nai Pan is Than Sadet, the island's most impressive waterfall, which was once King Chulalongkorn's favourite place.

Ko Tao

"Tao" means turtle, and the island is named for its shape when seen from out in the waters of the Gulf. Smaller than Samui and Pha-ngan, Ko Tao lies about 40 km. northwest of Ko Pha-ngan, and is also easily accessible from Chumphon. The island is particularly popular among divers, and has a reputation for some of the most exciting underwater excursions in the entire Gulf. Several dive companies based at Mae Hat, the island's only town, can arrange underwater excursions for beginners and experienced divers. There are many peaceful and idyllic beaches on the island such as Hat Sai Ri, the island's longest beach on its west coast, Hat Chalok Ban Kao and Hat Sai Daeng on the south coast. There is also a unique geological phenomenon at Ko Nang Yuan, a tiny cluster of islets just off the northwest coast of Ko Tao, where stunning causeways of sand join the islands, offering visitors the choice of two seas to swim in.

Ко Тао





Cruising in the Gulf

Getting There

By Air

For reservations, contact Bangkok Airways, Bangkok office Tel. 0 2265 5555 Samui Airport office Tel. 0 7724 5601-8. Website: www.bangkokair.com

By Rail

Trains leave from Hua Lamphong Railway Station in Bangkok to Surat Thani, from where it is necessary to take a bus to Don Sak Pier and then a ferry across to the islands.

Railway Station Hotline: 1690 or Hua Lamphong Railway Station Tel. 0 2220 4334

Surat Thani Railway Station Tel. 0 7731 1213

Website: www.railway.co.th

By Bus

Buses from Bangkok leave the Southern Bus Terminal three times a day for Ko Samui, but the fare does not include the ticket for the ferry. The bus takes around 14 hours. Bangkok Southern Bus Terminal Tel. 0 2435 1199 Surat Thani Bus Terminal Tel. 0 7720 0032 Website: www.transport.co.th

By Boat To Ko Samui

The ferries for passengers and cars from Don Sak Pier to Ko Samui depart from 6.00 a.m. to 7.00 p.m., taking about one and a half hours. Fare ranges between 84 and 220 baht. Some ferry company's fare may include a ticket for an air-conditioned bus. If one loves travelling at night to get a great view of stars and sky, there is also an overnight boat to Ko Samui which departs at 11.00 p.m. and arrives at 5.00 a.m.

To Ko Pha-ngan

There are three alternative piers to catch a boat from Don Sak Pier (Surat Thani), Na Thon (Ko Samui), and from the Ban Don Pier (overnight boat). Boat fares are between 80 and 160 baht.

To Ko Tao

To travel to this island, alternative departures are at Ko Pha-ngan, Ko Samui and Tha Yang Pier in Chumphon province. The fare is 400-500 baht. Nevertheless, going at night will cost only 200 baht. The boat departs at 12.00 a.m. arriving at 6.00 a.m.

- Raja Ferry (Don Sak, Ko Samui and Ko Pha-ngan)
 Tel. 0 7747 1151-3 (Don Sak office) or 0 7741 5230-3
 (Ko Samui office)
- Seatran Ferry (Don Sak, Ko Samui and Ko Pha-ngan)
 Tel. 0 7727 5060
- Ban Don Pier (overnight boat to Ko Samui and Ko Phangan)

Tel. 0 7728 4928

Tha Yang Sea Port (overnight boat to Ko Tao)
 Tel. 0 7750 3052-4

Accommodation

Ko Samui has a variety of hotels and guesthouses to suit all budgets, ranging from luxurious five-star hotels to simple bamboo bungalows on the beach. Ko Pha-ngan and Ko Tao also have many attractive places to stay. For further information, contact the Tourism Authority of Thailand (TAT) Samui Tourism Coordination Centre Tel. 0 7742 0504 or 0 7742 0720-2.

Ko Nang Yuan





It lies 644 km. south of Bangkok, and most visitors arriving by bus or train head on to the islands by ferry from here or the nearby Don Sak Pier. The provincial capital of Surat Thani rose to importance during the Srivijaya period (7th -13th centuries) because of its strategic position at the mouth of the Tapi and Phum Duang Rivers. These days its port is important for the trade in rubber and coconuts.

Surat Thani is southern Thailand's largest province, covering almost 13,000 sq. km., including the region of the Gulf of Thailand that contains its most famous beach resorts, on the islands of Ko Samui, Ko Pha-ngan and Ko Tao.

Major Attractions Chaiya

Located 54 km. north of Surat Thani, just a few kilometres east of Highway No. 41, Chaiya is one of southern Thailand's oldest towns, believed to have been a centre of the Srivijayan Empire, which was a Mahayana Buddhist sect based in Sumatra, with strong Indian influences. In fact, it is likely that the town's name comes from the second part of the word "Srivijaya." A great number of artefacts dating back a thousand years or more have been recovered here, including a bronze statue of Avalokitesvara Bodhisattva, an acclaimed masterpiece now on display in the National Museum in Bangkok. Chaiya's two main sights are Wat Phra Borommathat and the Chaiya National Museum, located next to each other on the west side of town. The main feature of the temple is its Chedi, which dates back to the ninth century and is one of the few remaining examples of Srivijayan architecture.

Ratchaprapha Dam

Wat Phra Borommathat Chaiya

Surat Thani

The provincial capital of Surat Thani rose to importance during the Srivijaya period (7th -13th centuries) because of its strategic position at the mouth of the Tapi and Phum Duang Rivers.



Khao Sok National Park

Covering an area of over 700 sq. km. in the west of Surat Thani, Khao Sok National Park consists of tropical rainforest draped over limestone outcrops, which form hundreds of islands in Ratchaprapha Dam, resulting in some of the country's most dramatic landscapes. The Park is home to elephants, bears and even a few tigers, though visitors are more likely to hear the raucous whoops of gibbons and glimpse a few of the 188 bird species during a stay in the park. Khao Sok also has the world's largest flower, the Raffiesia Kerrii, which can grow up to 70 centimetres wide when it blooms for a few days in December or January.

There are several hiking trails within the park that are suitable for everyone, though for steep routes hikers must be in good physical condition. A less strenuous, but equally pleasurable activity is to take a canoe trip around the towering rocks that protrude from the dam. Khao Sok is best visited between Janu-

Meditation at Wat Suan Mokkh





Chak Phra Festival

ary and April, when skies are usually clear. There are plenty of places to stay near the visitor centre.

National Park, Wildlife and Plant Conservation Department Tel. 0 2562 0760

Khao Sok National Park Tel. 0 7739 5139

Website: www.dnp.go.th

Special Interest Wat Suan Mokkh

This forest temple, located 6 km. south of Chaiya on Highway No. 41, means "Garden of Liberation" and was home to the late Buddhadasa Bhikkhu, one of Thailand's most revered monks, famous for his "back-to-basics" approach to Buddhism. Both Thais and foreigners flock here to study meditation courses, which begin on the first day of every month and last for ten days. The technique used is called "mindfulness with breathing" by which meditators keep their attention on their breathing, and return to it whenever the mind wanders. Foreigners study in the International Dharma Heritage building just a kilometre from Wat Suan Mokkh, and visitors are welcome to drop by any time.

Tel. 0 7743 1661-2, 0 7743 1596-7, 0 7743 1552



Ко Тао

Website: www.suanmokkh.org

Special Event Chak Phra Festival

"Chak Phra" literally means "pulling the Buddha", and takes place at the end of Buddhist Lent in October when Buddha images from all the town's temples are paraded along the streets, and the most important one is floated with pride on the river. It is a time of great joy, and people offer new robes and daily necessities to the monks, while Tapi River becomes the scene of some exciting longboat racing.

Getting There

By Air

Thai Airways operates flights between Bangkok and Surat Thani daily. (1 hour 15 minutes.) Bangkok office Tel. 0 2280 0060, 0 2628 2000

Website: www.thaiairways.com

By Rail

Ko Tao Pier

Trains from Hua Lamphong Railway Station in Bangkok to Surat Thani leave many times a day and take 12 hours. The Surat Thani Railway Station is 12 km. from town and there is a shuttle bus between the station and the town.

Railway Station Hotline: 1690

Hua Lamphong Railway Station Tel. 0 2220 4334 Surat Thani Railway Station Tel. 0 7731 1213

Website: www.railway.co.th

By Bus

Several buses leave the Southern Bus Terminal in Bangkok for Surat Thani daily.

Bangkok Southern Bus Terminal Tel. 0 2435 1199 Surat Thani Bus Terminal Tel. 0 7720 0032 Website: www.transport.co.th

By Car

Take Highway No. 4 via Phetchaburi, Prachuap Khiri Khan and finally Highway No. 41 to reach Surat Thani.

Accommodation

Ask for recommendations on where to stay in Surat Thani at

Mu Ko Angthong National Marine Park





a convenient place to take a boat to Ko Tao, which is in Surat Thani but easier to approach from here. Yet visitors should not be too hasty to leave Chumphon's pretty coastline, as there are fine beaches and coral-ringed offshore islands both north and south of town.

Situated almost 500 km. south of Bangkok and nearly 200

Near the provincial capital, the southbound road splits into two, one following the south Gulf coast and the other branching over to the Andaman coast. Chumphon's port at Pak Nam is

Situated almost 500 km. south of Bangkok and nearly 200 km. north of Surat Thani, Chumphon, covering approximately 6,010 sq. km., is a tiny province with the important title of "Gateway to the South" of Thailand.

Major Attractions

Hat Thung Wua Laen

Easy to reach and situated 16 km. north of town, this sandy beach is backed by lush hills and is a good place for relaxing or setting off on diving and snorkelling trips to nearby coral reefs. There are several resorts and bungalows right on the beach, making this a tempting place to stay. The Chumphon Cabana Resort rents out diving equipment, offers instruction and arranges boat trips to dive sites.

Chumphon Cabana Resort Bangkok office Tel. 0 2427 1825 Chumphon office Tel. 0 7756 0245-7

Website: www.cabana.co.th

Hat Sai Ri


It is also possible to go diving or snorkelling around the islands

Hat Sai Ri



Chumphon

Chumphon, covering approximately 6,010 sq. km., is a tiny province with the important title of "Gateway to the South" of Thailand.





Ko Langa Chio

of Mu Ko Chumphon National Park near Hat Sai Ri, which is 20 km. south of Chumphon. The beach is another long stretch of enticing sand with lodgings.

Mu Ko Chumphon National Park

This small park, covering 317 sq. km., has its headquarters 21 km. south of town near Hat Sai Ri. Visitors may camp here and walk along trails that lead off from the Tourist Information

Fruit Market, Amphoe Lang Suan

Centre. The park includes beaches like Thung Makham and Arunothai, as well as over 40 small offshore islands. Several of them, like Ko Chorakhe and Ko Ngam, are surrounded by beautiful coral reefs, while Ko Thong Lang has a long white sandy beach. Tel. 0 7755 8144

Chumphon National Museum

Open on Wednesday to Sunday from 9 a.m. to 4 p.m., this museum includes displays on the province's history with titles such as, Chumphon during World War II, Chumphon and Typhoons, plus Nature and Outstanding Heritage of Chumphon. It is located in the Chumphon Governmental Centre, Khao Sam Kaeo, Tambon Nacha-ang, Amphoe Mueang on Phetchakasem Road at the 484-km. marker before approaching Pathomphon junction.

Tel. 0 7750 4105, 0 7750 4246

Chumphon Night Market

After dark, stalls are set up along Krom Luang Chumphon Road creating a lively night market, just near the train station, which is a good place to explore on foot. Try a new Thai snack, pick up a pizza or enjoy a coffee at one of the many shops and street outlets.

Special Event

Chumphon Marine Festival

Each March or April, the town helds a Marine Festival, which includes cultural and folk art exhibits, a fishing competition, and seafood festival, as well as a mini-marathon and a wind-surfing competition at Hat Sai Ri.

Orchards in Amphoe Lang Suan





Mu Ko Chumphon National Park

Getting There

By Rail

Chumphon is on the rail line from Bangkok to the south (about 8-9 hours.) Visitors can take a train from either Hua Lamphong Railway Station or Thon Buri Railway Station (formerly known as Bangkok Noi Railway Station) in Bangkok. Railway Station Hotline: 1690

Hua Lamphong Railway Station Tel. 0 2220 4334 Thon Buri Railway Station Tel. 0 2411 3102

Chumphon Railway Station Tel. 0 7751 1103

Website: www.railway.co.th

By Bus

Visitors can take either a regular or an air-conditioned Bangkok-Chumphon bus.

Bangkok Southern Bus Terminal Tel. 0 2435 1199

Chumphon Bus Terminal Tel. 0 7757 6796

Website: www.transport.co.th

H.R.S. Chumphon

By Car

From Bangkok, take a 6-to-7-hour-drive south of Bangkok along Highway No. 4 (Phetchakasem) via Phetchaburi, Prachuap Khiri Khan, then turn left at Pathomphon junction and drive 8 kilometres to the town.

Accommodation

Ask for recommendations on where to stay in Chumphon at the TAT Southern Office: Region 5 Tel. 0 7728 8817-9. Website: www.tourismthailand.org.

Ko Khai





Namtok Punyaban

Ranong

In the northeast of the province, the Kra Isthmus signals the narrowest point of the peninsula, where just 44 km. separate the Andaman Sea from the Gulf of Thailand.

Covering an area of 3,298 sq. km., Ranong is located 568 km. from Bangkok and about 300 km. north of Phuket. It is bordered to the west by the Andaman Sea, to the north by Myanmar, to the east by Chumphon and to the south by Surat Thani.

Ranong is the wettest province in Thailand, with over 4,000 mm. of rain per year, and also the country's least populous province. As it has a long rainy period, which lasts for around 8 months each year, it is best visited between December and April. Its compact area includes many natural wonders such as hot springs, waterfalls, white sandy beaches and offshore islands. In the northeast of the province, the Kra Isthmus signals the narrowest point of the peninsula, where just 44 km. separate the Andaman Sea from the Gulf of Thailand.

Major Attractions


Ranong Hot Springs and Raksawarin Arboretum

Just 1 km. to the east of town, on the grounds of Wat Tapotharam, are some hot springs, which bubble up out of the ground at a scalding 65-70 degrees Celsius. This is too hot to bathe in, but the rustic public baths are a much cooler 42 degrees, while the nearby Jansom Thara Hotel has a large public spa that uses the same waters. The hot springs are surrounded by the Raksawarin Arboretum, where there are benches for relaxing in the shade, and from where it is possible to take elephant rides. Try the Jansom Hot Spa Ranong Hotel, with its own mineral water spa from a natural geyser.

Website: www.jansomthararanong.com

Ranong Hot Springs





Kra Isthmus

Victoria Point

Ranong has long been popular among Thais as a jumping off point for a glimpse into Myanmar at Victoria Point, known as Ko Thuang to the Burmese and Ko Song to the Thais. Boats leave from Saphan Pla, Ranong's port and harbour about 5 km. southwest of the town centre. For a small fee, foreigners can also take the short boat ride across the Kra Buri River to this bustling island, which is mostly dedicated to fishing, but also produces a high number of champion kick-boxers. Among the many shops in Victoria Point are some selling intricately made baskets, lacquerware and gems.

Immigration Checkpoint Tel. 0 7782 1216

Kra Isthmus

The narrowest part of the peninsula that connects Thailand with Myanmar is Ban Thap Li, 545 km. from Bangkok and 66 km. northeast of Ranong town. A small monument just off Highway No. 4 marks the spot where the peninsula's waist measures a slender 44 km., while just 22 km. separate the Gulf of Thailand from Kra Buri River, which flows south into the Andaman, and forms the border between Thailand and Myanmar.

Namtok Ngao

Located within sight of Highway No. 4, about 12 km. south of Ranong, this waterfall tumbles down from a great height, and is particularly impressive during the wet season.

National Park, Wildlife and Plant Conservation Department Tel. 0 2562 0760

Namtok Ngao National Park Tel. 0 7784 8181

Website: www.dnp.go.th

Ko Chang

Not to be confused with Thailand's second largest island with the same name over on the eastern gulf, this 18 sq. km. island has four beaches strung along its west coast, and also bungalows to rent. Though there is a small village here, there are no cars as yet, so it is a very tranquil place.

Ko Phayam

Similar in size and just south of Ko Chang, Ko Phayam thrives on its cashew orchards, tended by a handful of local residents, who include "Chao Le" or sea gypsies. The island also has some great beaches, and accommodation on Ao Yai and Ao Khao Khwai. Both these islands are best visited between November and May, to avoid the monsoon rains. Longtail boats to Ko Chang and Ko Phayam leave from Saphan Pla port near Ranong.

Laemson National Park

Situated 45 km. south of Ranong on the Andaman Sea coast and occupying 315 sq. km., including over 60 km. of coastline, two archipelagoes and 8 islands, Laemson National Park offers a chance to enjoy unspoiled nature, as few people live in this region. The Park headquarters is at Hat Bang Ben, which is typical of others in the region, a broad spread of sand, backed by shady casuarina. Four kilometres further on from here, Hat Laemson is a memorably peaceful spot, good for birdwatching. Park staff can arrange boat trips out to other islands such as Ko Khang Khao and Ko Kam Yai, the latter of which has some fabulous beaches and lies an hour and a half off the coast. National Park, Wildlife and Plant Conservation Department Tel. 0 2562 0760 Laemson National Park Tel. 0 1978 6620 Website: www.dnp.go.th

Ko Chang



Getting There

By Air

Phuket Air flies one flight daily between Bangkok and Ranong (1 hour 20 minutes.)

Phuket Air Bangkok office Tel. 0 2679 8999 (Headquarters) or 0 2535 6695 (Bangkok International Airport) or 0 7782 4591-2 (Ranong Airport)

Website: www.phuketairlines.com

By Bus

Both air-conditioned and regular buses in Bangkok depart from the Southern Bus Terminal to Ranong every day (8 hours.) Bangkok Southern Bus Terminal Tel. 0 2435 1199 Ranong Bus Terminal Tel. 0 7781 1548

Website: www.transport.co.th

By Car

From Bangkok, take Highway No. 4 via Phetchaburi, Prachuap Khiri Khan and Chumphon, a total distance of 568 km.


Accommodation

Ask for recommendations on where to stay in Ranong at the TAT Southern Office: Region 5 Tel. 0 7728 8817-9.

Website: www.tourismthailand.org

Laemson National Park







TOURISM AUTHORITY OF THAILAND

HEAD OFFICE

Tourism Authority of Thailand 1600 New Phetchaburi Road, Makkasan, Ratchathewi, Bangkok 10400 THAILAND Tel: 66 2250 5500 (120 automatic lines) Fax: 66 2250 5511 http://www.tourismthailand.org E-mail Address: center@tat.or.th

OVERSEAS OFFICES ASIA & PACIFIC KUALA LUMPUR

Tourism Authority of Thailand Suite 22.01, Level 22nd FL, Menara Citibank,165, Jalan Ampang, 50450 Kuala Lumpur, MALAYSIA Tel: (60 3) 216-23480 Fax: (60 3) 216-23486 E-mail Address: sawatdi@po.jaring.my, tatkul@tat.or.th

Areas of Responsibility: Malaysia and Brunei Darussalam

SINGAPORE

Tourism Authority of Thailand c/o Royal Thai Embassy 370 Orchard Rd., SINGAPORE 238870 Tel: (656) 235 7901 Fax: (656) 733 3653

E-mail Address: tatsin@singnet.com.sg,

Areas of Responsibility: Singapore, Indonesia and The Philippines

HONG KONG

tatsin@tat.or.th

Tourism Authority of Thailand Room 1901 Jardine House, 1 Connaught Place, Central, HONG KONG Tel: (852) 2868 0732, 2868 0854 Fax: (852) 2868 4585, 2868 0428 E-mail Address: tathkg@pacific.net.hk, tathkg@tat.or.th Areas of Responsibility: Hong Kong, Macau

BEHING

Tourism Authority of Thailand Room 902, Office Tower E1, Oriental Plaza, No.1 East Chang An Avenue, Dong Cheng District, Beijing, 100738 CHINA Tel: (86 10) 8518 3526-29 Fax: (86 10) 8518 3530 E-mail Address: tatbjs@tat.or.th, tatbjs@sohu.com Areas of Responsibility: People's Republic of China (except Hong Kong SAR, Macau SAR and Taiwan) and Mongolia

TAIPE

Tourism Authority of Thailand
13th Fl., Boss Tower, No 111 Sung Chiang
Rd.(Near Nanking East Road Junction)
Taipei 104, TAIWAN
Tel: (886 2) 2502 1600
Fax: (886 2) 2502 1603
E-mail Address: tattpe@ms3.hinet.net,
tattpe@tat.or.th
Area of Responsibility: Taiwan

TOKYO Tourism Authority of Thailand

Yurakucho Denki Building, South Tower 2nd Fl., Room 259, 1-7-1 Yurakucho Chiyoda-ku, Tokyo 100-0006, JAPAN Tel: (813) 3218 0335
Fax: (813) 3218 0355
Fax: (813) 3218 0655
E-mail Address: tattky@tattky.com, tattky@tatt.or.th
Areas of Responsibility: Northern Area of Honshu Island: Tohoku, Kanto and Hokkaido Island

Tourism Authority of Thailand

Technoble Yotsubashi Bldg., 3rd Fl., 1-6-8 Kitahorie, Nishi-ku, Osaka 550-0014 JAPAN Tel: (81 6) 6543 6654, 6543 6655 Fax: (81 6) 6543 6660 E-mail Address: info@tatosa.com, tatosa@tat.or.th

Areas of Responsibility: Southern Area of Honshu Island: Kinki, Chugoku and Chubu

Tourism Authority of Thailand

EL Gala Bldg. 6th Fl., 1-4-2, Tenjin, Chuo-ku, Fukuoka 810-0001 JAPAN Tel: (81 92) 725 8808 Fax: (81 92) 735 4434 E-mail Address: tatfuk@tatfuk.com, tatfuk@tat.orth Areas of Responsibility: Kyushu Island, Shikoku Island and Okinawa

SECTI

Tourism Authority of Thailand Coryo Daeyungak Center Building RM. No.604, 6h Fl., 25-5, 1-Ka, Chungmu-Ro, Chung-Ku, Seoul 100-706, KOREA Tel: (82 2) 779 5417, 779 5418, 771 9650 Fax: (82 2) 779 5419 E-mail Address: info@tatsel.or.kr, tatsel@ tat or th

Area of Responsibility: Republic of Korea

NEW DELHI

Tourism Authority of Thailand Royal Thai Embassy 56-N, Nyaya Marg, Chanakyapuri, New Delhi, INDIA 110021 Tel: (91 11) 2410 5408 Fax: (91 11) 2410 5409 E-mail Address: tat@thaiemb.org.in Areas of Responsibility: India, Bangladesh, Sri Lanka, Pakistan and Nepal

SYDNEY

Tourism Authority of Thailand
2nd Fl., 75 Pitt Street,
Sydney, NSW 2000 AUSTRALIA
Tel: (61 2) 9247 7549
Fax: (61 2) 9251 2465
E-mail Address: info@thailand.net.au,
tatsyd@tat.or.th
Areas of Responsibility: Australia, New
Zealand and the South Pacific

EUROPE LONDON

Tourism Authority of Thailand
3rd Fl., Brook House, 98-99 Jermyn Street,
London SW1Y 6EE, U.K.
Tel: (44 207) 925 2511
Fax: (44 207) 925 2512
E-mail Address: info@thaismile.co.uk,
tatuk@tat.or.th
Areas of Responsibility: United Kingdom,
Ireland, South Africa, Iran, Iraq, Jordan,
Lebanon, Syria and the Middle East: Bahrain,
Kuwait, Oman, Qatar, Saudi Arabia, U.A.E.
FRANKFURT
Thailandisches Fremdenverkehrsamt

Bethmann Str.58, D-60311 Frankfurt/M.,

GERMANY

Tel: (49 69) 138 139 0

Fax: (49 69) 138 139 50 E-mail Address: info@thailandtourismus.de, tatfra@tat.or.th Areas of Responsibility: Germany, Austria, Slovenia, Croatia, Switzerland, Liech-

Areas of Responsibility: Germany, Austria, Slovenia, Croatia, Switzerland, Liechtenstein, Romania, Yugoslavia, Bulgaria, Moldova, Macedonia, Albania, Czech Republic, Slovakia, Poland, Hungary and Bosnia-Herzegovina

PARIS

PARIS
Office National du Tourisme de Thailande
90, Avenue des Champs-Elysees, 75008
Paris, FRANCE
Tel: (33 1) 5353 4700
Fax: (33 1) 4563 7888
E-mail Address: tatpar@wanadoo.fr, tatpar@tat.or.th
Areas of Responsibility: France, Belgium,

ROME

Via Barberini 68, 4th FL, 00187 Roma, ITALY
Tel: (39 06) 420 14422, 420 14426
Fax: (39 06) 487 3500
Famil Address: tat rome@iol it_tatrome

Ente Nazionale per il Turismo Thailandese

Luxembourg and The Netherlands

E-mail Address: tat.rome@iol.it, tatrome@tat.or.th

Areas of Responsibility: Italy, Spain, Greece, Portugal, Israel, Egypt, Turkey and Cyprus

Tourism Authority of Thailand

STOCKHOLM

SWEDEN
Tel: (46 8) 700 56 90
Fax: (46 8) 700 56 99
E-mail Address: info@tourismthailand.se
Areas of Responsibility: Sweden, Norway,
Denmark, Finland, Iceland, Russia, Belarus,
Ukraine, Georgia, Armenia, Azerbaijan,
Kazakhstan. Uzbekistan. Turkmenistan.

Tajikistan, Kyrgyz, Estonia, Latvia and

Drottninggatan 33 GF, 111 51 Stockholm,

THE AMERICAS LOS ANGELES

Lithuania

Tourism Authority of Thailand 611 North Larchmont Boulevard, 1st Fl., Los Angeles, CA 90004, U.S.A. Tel: (1 323) 461 9814 Fax: (1 323) 461 9834 E-mail Address: tatla@ix.netcom.com, tatla@at.or.th Areas of Responsibility: Alaska, Arizona, California, Colorado, Hawaii, Idaho, Kans

Areas of Responsionity. Alaska, Alizona, California, Colorado, Hawaii, Idaho, Kansas, Montana, Nebraska, Nevada, New Mexico, North Dakota, Oklahoma, Oregon, South Dakota, Texas, Utah, Washington, Wyoming, Guam Island and all Central and Southern America Countries

NEW YORK

Tourism Authority of Thailand 61 Broadway, Suite 2810 New York, N.Y. 10006

Tel: (1 212) 432 0433 Fax: (1 212) 269 2588

E-mail Address: info@tatny.com, tatny@tat.or.th

Areas of Responsibility: Alabama, Arkansas, Connecticut, Delaware, Florida, Georgia, Illinois, Indiana, Iowa, Kentucky, Louisiana, Maine, Maryland, Massachusetts, Michigan, Minnesota, Mississippi, Missouri, New York, New Hampshire, New Jersey, North Carolina, Ohio, Pennsylvania, Rhode Island, South Carolina, Tennessee, Vermont, Virginia, Washington D.C., West Virginia, Wisconsin, Puerto Rico and the Bahamas and Canada Counties (West Canada: Alberta, British Columbia, Manitoba, Northwest Territories, Saskatchewan and Yukon East Canada: Ontario, Quebec, New Brunswick, Nova Scotia and New Foundland)

LOCAL OFFICES

North

TAT Northern Office: Region 1

105/1 Chiang Mai-Lamphun Rd., Amphoe Mueang, Chiang Mai 50000 Tel: 66 5324 8604, 66 5324 8607, 66 5324 1466 Fax: 66 5324 8605

E-mail Address: tatchmai@tat.or.th Areas of Responsibility: Chiang Mai, Lamphun, Lampang and Mae Hong Son

TAT Northern Office: Region 2

448/16 Singhakhlai Rd., Amphoe Mueang, Chiang Rai 57000 Tel: 66 5371 7433, 66 5374 4674-5 Fax: 66 5371 7434 E-mail Address: tatchrai@tat.or.th Areas of Responsibility: Chiang Rai, Phayao, Phrae and Nan

TAT Northern Office: Region 3

209/7-8 Surasi Trade Center, Boromtrailokanat Rd., Amphoe Mueang, Phitsanulok 65000

Tel: 66 5525 2742-3, 66 5525 9907 Fax: 66 5523 1063

E-mail Address: tatphlok@tat.or.th Areas of Responsibility: Phitsanulok, Phetchabun. Sukhothai and Uttaradit

TAT Northern Office: Region 4

193 Taksin Rd., Tambon Nong Luang, Amphoe Mueang, Tak 63000 Tel: 66 5551 4341-3 Fax: 66 5551 4344 E-mail Address: tattak@tat.or.th Areas of Responsibility: Tak, Phichit and Kamphaeng Phet

Central Region

TAT Central Region Office: Region 1

Saengchuto Rd., Tambon Ban Nuea, Amphoe Mueang, Kanchanaburi 71000 Tel: 66 3451 1200, 66 3451 2500, 66 3462 3691 Fax: 66 3451 1200 E-mail Address: tatkan@tat.or.th Areas of Responsibility: Kanchanaburi, Nakhon Pathom, Samut Sakhon and Samut Songkhram

TAT Central Region Office: Region 2

500/51 Phetchakasem Rd., Cha-am, Phetchaburi 76120
Tel : 66 3247 1005-6
Fax: 66 3247 1502
E-mail Address: tatphet@tat.or.th
Areas of Responsibility: Phetchaburi
(Cha-am), Ratchaburi and Prachuap Khiri Khan

TAT Central Region Office: Region 3

609 Mu 10 Tamnak Rd., Bang Lamung, Chon Buri 20260 Tel: 66 3842 8750, 66 3842 7667 Fax: 66 3842 9113 E-mail Address: tatchon@tat.or.th Areas of Responsibility: Chon Buri (Pattaya) and Samut Prakan

TAT Central Region Office: Region 4

153/4 Sukhumvit Rd., Amphoe Mueang, Rayong 21000 Fel: 66 3865 5420-1, 66 3866 4585 Fax: 66 3865 5422 E-mail Address: tatryong@tat.or.th Areas of Responsibility: Rayong and Chanthaburi

TAT Central Region Office: Region 5

100 Mu 1 Trat-Laem Ngop Rd., Tambon Laem Ngop, Amphoe Laem Ngop, Trat 23120 Tel : 66 3959 7259-60 Fax: 66 3959 7255 E-mail Address: tattrat@tat.or.th Areas of Responsibility: Trat and its islands

TAT Central Region Office: Region 6

108/22 Mu 4, Tambon Pratu Chai, Amphoe Phra Nakhon Si Ayutthaya, Phra Nakhon Si Ayutthaya 13000 Tel : 66 3524 6076-7 Fax: 66 3524 6078 E-mail Address: tatyutya@tat.or.th Areas of Responsibility: Phra Nakhon Si Ayutthaya, Saraburi, Ang Thong, Suphan Buri. Pathum Thani and Nonthaburi

TAT Central Region Office: Region 7

Rop Wat Phrathat Rd., Amphoe Mueang, Lop Buri 15000 Tel: 66 3642 2768-9 Fax: 66 3642 4089 E-mail Address: tatlobri@tat.or.th Areas of Responsibility: Lop Buri, Nakhon Sawan, Uthai Thani, Chai Nat and Sing Buri

TAT Central Region Office: Region 8

182/88 Mu 1 Suwannason Rd., Amphoe Mueang, Nakhon Nayok 26000 Tel: 66 3731 2282, 66 3731 2284 Fax: 66 3731 2286 E-mail Address: tatnayok@tat.or.th Areas of Responsibility: Nakhon Nayok, Sa Kaeo, Prachin Buri and Chachoengsao

Northeast

TAT Northeastern Office: Region 1

2102-2104 Mittraphap Rd., Amphoe Mueang, Nakhon Ratchasima 30000 Tel: 66 4421 3666, 66 4421 3030 Fax: 66 4421 3667 E-mail Address: tatsima@tat.or.th Areas of Responsibility: Nakhon Ratchasima, Surin, Buri Ram and Chaiyaphum

TAT Northeastern Office: Region 2

264/1 Khuean Thani Rd., Amphoe Mueang, Ubon Ratchathani 34000 Tel: 66 4524 3770, 66 4525 0714 Fax: 66 4524 3771 E-mail Address: tatubon@tat.or.th Areas of Responsibility: Ubon Ratchathani, Amnat Charoen, Si Sa Ket and Yasothon

TAT Northeastern Office: Region 3

15/5 Pracha Samoson Rd., Amphoe Mueang, Khon Kaen 40000 Tel : 66 4324 4498-9 Fax: 66 4324 4497 E-mail Address: tatkhkn@tat.or.th Areas of Responsibility: Khon Kaen, Roi Et, Maha Sarakham and Kalasin

TAT Northeastern Office: Region 4

184/1 Sunthon Wichit Rd., Amphoe Mueang, Nakhon Phanom 48000 Tel: 66 4251 3490-1 Fax: 66 4251 3492 E-mail Address: tatphnom@tat.or.th Areas of Responsibility: Nakhon Phanom, Sakon Nakhon and Mukdahan

TAT Northeastern Office: Region 5

16/5 Mukmontri Rd., Amphoe Mueang, Udon Thani 41000 Tel: 66 4232 5406-7 Fax: 66 4232 5406 E-mail Address: tatudon@tat.or.th Areas of Responsibility: Udon Thani, Nong Khai, Nong Bua Lamphu and Loei

South

TAT Southern Office: Region 1 1/1 Soi 2 Niphat Uthit 3 Rd..

Amphoe Hat Yai, Songkhla 90110 Tel: 66 7424 3747, 66 7423 8518, 66 7423 1055 Fax: 66 7424 5986 E-mail Address: tatsgkhl@tat.or.th Areas of Responsibility: Songkhla (Hat Yai) and Satun

TAT Southern Office: Region 2

Sanam Namueang, Ratchadamnoen Rd., Amphoe Mueang, Nakhon Si Thammarat 80000 Tel: 66 7534 6515-6
Fax: 66 7534 6517
E-mail Address: tatnksri@tat.or.th
Areas of Responsibility: Nakhon Si Thammarat, Trang and Phatthalung

TAT Southern Office: Region 3

102/3 Mu 2 Narathiwat-Takbai Rd., Tambon Kaluwo Nuea, Amphoe Mueang, Narathiwat 96000 Tel : 66 7352 2413, 66 7351 6144, 66 7352 2411 Fax: 66 7352 2412 E-mail Address: tatnara@tat.or.th Areas of Responsibility: Narathiwat, Yala and Pattani

TAT Southern Office: Region 4

73-75 Phuket Rd., Amphoe Mueang, Phuket 83000 Tel: 66 7621 2213, 66 7621 1036, 66 7621 7138 Fax: 66 7621 3582 E-mail Address: tatphket@tat.or.th Areas of Responsibility: Phuket, Phang-nga and Krabi

TAT Southern Office: Region 5

5 Talat Mai Rd., Amphoe Mueang, Surat Thani 84000 Tel: 66 7728 8817-9 Fax: 66 7728 2828 E-mail Address: tatsurat@tat.or.th Areas of Responsibility: Surat Thani, Chumphon and Ranong