

Krabi





Contents

Krabi	10
Attractions	12
Interesting Activities	23
Excursions	25
How To Get There	26
Events & Festivals	27









Tha-le Waek

Krabi

Krabi's major attractions are located largely along its extensive coastline, which contains several well-known beaches and bays, and numerous offshore tropical islands.

This coastal province covers an area of 4,709 square kilometres and is located 814 km. south of Bangkok. Krabi's major attractions are located largely along its extensive coastline, which contains several well-known beaches and bays, and numerous offshore tropical islands.

History

From archaeological discoveries, it is believed that Krabi was one of the oldest communities in Thailand dating from the prehistoric period. It is also believed that Krabi was once the town of Ban Thai Samo, one of 12 royal cities that used a monkey as the town symbol. Krabi was a dependency town of the Nakhon Si Thammarat Kingdom. Another legend indicates that the town may have taken its name after the meaning of Krabi, which means sword. This may have stemmed from a legend that says an ancient sword was unearthed prior to the city's founding. Later, the sword became a symbol of Krabi.

Geography

Krabi's mountainous physical geography is broken by highlands and plains on the mainland; the provincial administration also covers more than 130 large and small islands in the Andaman Sea. Natural forest cover is chiefly mangrove and Cassia trees. Krabi's sandy clay soil is perfect for a variety of agricultural produce, including rubber trees, palms, oranges, coconuts, and coffee. The Krabi River flows 5 kilometres through the town and empties into the Andaman Sea at Tambon Pak Nam.

Ao Nang



Attractions

Khao Khanap Nam

Khao Khanap Nam is regarded as the symbol of Krabi. It sits before the city and can be visited by long-tail boat from Chao Fa Pier. Travel time is about 15 minutes. From the boat, one climbs a staircase to see caves with stalactites and stalagmites. A boat can be rented for 300 baht per trip to visit Khao Khanap Nam, mangrove forests and the Ko Klang fishing village.

Susan Hoi or Fossil Shells Beach

Situated at Ban Laem Pho, 17 kilometres from town. The area was once a large freshwater swamp, home to a kind of snail. Over eons dating from the Tertiary Age, about 40 million years ago, these snails lived and died by the millions. Eventually, weather changes caused the swamp's disappearance, but by then the layer of fossilised snail shells was 40 centimetres thick, resting on 10 centimetres of lignite below which is the subsoil. Because of geographic upheavals, the fossilised shells are now distributed in great broken sheets of impressive magnitude on the seashore at Laem Pho.

Ao Nang

This bay is situated some 20 km. from town. Its white sandy beach stretches to the foot of a prominent limestone range. Accommodation is available along the beachfront. Other facilities include diving shops, boats for rent and sightseeing by canoe. From Ao Nang, tourists may hire boats to visit nearby attractions such as Hat Rai Le, Tham Phra Nang located on the land to the east of Ao Nang, as well as other offshore isles such as Ko Poda, Ko Kai, Ko Mo and Ko Thap.

Hat Noppharat Thara

Susan Hoi or Fossil Shells Beach



Khao Khanap Nam


This is a 3-km. long sandy beach located 6 km. from Ao Nang. The beach, paved with tiny seashells, was formerly called "Hat Khlong Haeng" by locals, which means "dried canal beach". The canal will dry up during low tide and the area turns into a long beach. The headquarters of *Hat Noppharat Thara-Mu Ko Phi Phi National Park* are situated here. The park covers a large area both onshore and offshore. Website: www. dnp.go.th

Hat Rai Le

This beach is generally divided into two sections, east and west. West Rai Le offers a broad sandy beach. Although it has less facilities to offer than Ao Nang, West Rai Le is quieter and more peaceful.

Across the peninsula from West Rai Le is East Rai Le, which Hat Rai Le





Hat Tham Phra Nang

varies from the other beaches in the area. It could actually be classified as a mud flat, especially during low tide. Even so, it does offer some rather remarkable views. One end of the beach is covered with mangroves.

Hat Tham Phra Nang

Accessible only by boat, this sweeping beach offers fine-grained white sand and crystalline waters, as well as magnificent cliffs and caves. Although visitors flock to this beach year-round, it is still extremely pristine, and considered to be the most attractive one in the area.

The Inner and Outer Phra Nang Caves, and Phra Nang Lagoon are close by, and offer some truly spectacular views. Accommodation is available over a wide price range. Despite the fact that it is reachable only by boat, this area offers plenty of recreational activities.

Wat Tham Suea

This temple, also known as "Tiger Cave", is 9 km. north of Krabi Town. The inside of this cave features tiger prints captured in stone, and it's in the middle of a lush forest, with enormous, ancient trees. As well as serving as a temple, this site is also very significant archaeologically, as many artefacts have been found on the premises, including tools, pottery, and a mould for the Buddha's footprint. In addition, there are

several other caves in the surrounding hills.

Tham Sadet

Wat Tham Suea

This cave is at Ban Nong Ngok, 7 km. from Krabi town. The villagers named it to mark the visit of King Rama IV (before he ascended to the throne). The cave features marvellous stalactite and stalagmite formations.

Krabi Horticultural Centre

This agrotourism attraction, supported by the Department of Agricultural Extension, is some 20 km. from Krabi on the way to Amphoe Ao Luek. The centre covers a large area and boasts a collection of local fruits, flowers and plants.

Mu Ko Phi Phi

Phi Phi Mu Ko is located an equal distance from both Krabi and Phuket, about 40 km. Made up of six small and large isles, the main features are sheer limestone cliffs and rocks. Some have beautiful beaches and coral reefs. The best time for a visit is between November and April.

Ko Phi Phi Don covers an area of 28 sq. km. Laem Tong in the north offers beautiful marine nature. Diving can be done as well at Laem Hua Raket, Hat Yao and Hin Phae. A number of accommodation is available.

Ko Phi Phi Le is a lovely island that covers an area of only 6.6 sq. km. It is surrounded by limestone mountains and high hills with jutting cliffs. On average, the sea is 20 metres deep and the deepest point to the south of the island is around 34 metres. Ko Phi Phi Le is blessed with scenic bays such as Ao Pi Le, Ao Maya, and Ao Lo Sa Ma. In the northeast of the island is a





Ao Lo Sa Ma

large cave called Tham Viking. The cave was renamed "Tham Phaya Nak or "Serpent Cave" by His Majesty King Bhumibol Adulyadej because of a stone resembling the mythical creature, which His Majesty saw when he paid a visit here in 1972. The cave is considered sacred to locals who come here to collect swallows"nests. Inside the eastern and southern parts of the cave are ancient colour paintings of elephants and various types of boats, including an Arabian sailboat, a European sailboat, a sampan, a Chinese junk, and a steamboat. It is believed the paintings were the works of sea merchants or pirates because the study of west-to-east ship routes indicates that this area may have been a stopover for boats seeking shelter from storms, transferring cargo or making repairs.

Ko Yung is north of Ko Phi Phi Don. The island has a stone beach to the east and small sandy beaches amid valleys. It is teeming with various kinds of colourful coral reefs.

Ko Phai is north of Ko Phi Phi Don and not far from Ko Yung. Marvellous beaches are in the north and east of the island. The bank of coral reefs with antler corals, in particular, stretches from north to south of the island. The best time to visit Ko Phi Phi is during the monsoon-free season, which is from November to April.

Ferries depart from Chao Fa Pier in Krabi town to Ko Phi Phi at 10 a.m. and 2.30 p.m. The $2^{1}/_{2}$ hour trip costs about 150 baht per person. Heading back, the ferries leave Ko Phi Phi at 9 a.m. and 1 p.m. A one-day trip on a speedboat is available at Ao Nang.

The trip runs from 9 a.m. to 5 p.m. Tel. 0 7563 7152-3 for more information. *Andaman Wave Master Co., Ltd.* operates boat services, departing Chao Fa Pier at 10 a.m. and 2 p.m. Tel. 0 7563 0471 (Krabi Office) or 0 2281 1463-5 (Bangkok Office). On arrival to Ko Phi Phi Don, trips to the surrounding islands can be made in a long-tail boat. Visitors travelling from Phuket can contact tour operators who organise a one-day trip to Ko Phi Phi.

Khao Phanom Bencha National Park

The park office is at Ban Huai To, 20 km. from town. The park covers a total area of 50 sq. km. with high mountains and thick forests. Its marvellous scenery is enhanced by streams, waterfalls, and wild animals. Namtok Huai To is some 500 metres from the park office. The waterfall plunges over rocks into 11 huge pools, each with their own name, such as Wang Thewada, Wang Sok, and Wang Chan. There is also Namtok Huai Sade, a 3-tier waterfall located 300 metres from the park office. Trekking to the peak of the Phanom Bencha Mountain, 1,397 metres high, is an interesting activity for adventurous tourists. Treks take at least 3 days, passing streams, waterfalls, caves and viewpoints on high cliffs. Admission is 200 baht per person. A tent can be rented for 50 baht a day per person. Contact the headquarters of Phanom Bencha National Park, P.O. Box 26 Amphoe Mueang, Krabi 81000, Tel. 0 7662 9013.

Than Bok Khorani National Park

The park office is situated 46 km. from town or 1 km. from Ao Luek Nuea Market. Near the park office there are several natural ponds of emerald water in a shady forested area. Tourists can enjoy swimming in these pools.

Other attractions in the park include several caves in limestone mountains, verdant mangrove forests, and beautiful islands which can be reached only by boat. Admission is 200 baht per person. Camping in the park can be done but tourists have to bring their own tents.

Tham Lot can be reached by boat from Bo Tho Pier. The pier is located 2 km. from Amphoe Ao Luek on the way to Laem Sak, where visitors can ride a long-tail boat along a canal passing through mangrove forests for 15 minutes. Tham Lot is a tunnel under a limestone mountain where a natural stream runs through a small tunnel and charming stalactite and stalagmite formations are found. The cave can be visited only during low tide.

Tham Phi Hua To is 500 metres from Tham Lot and can be visited by boat from Bo Tho Pier. The cave is in Phi Hua To


Mountain which is surrounded by mangrove swamps. There are 2 split paths inside the cave. On the left lies the shortcut to the back of the cave where the sun can shine through, and on the right is a path to a chamber hall believed to have once been a shelter for cave dwellers. Prehistoric paintings of men, animals, human organs and numerous seashells can be seen in the cave. Big human skulls were also discovered, thus inspiring its name, "Big-headed Ghost Cave".

Tham Chao Le is located to the west of Laem Sak in a bay surrounded by mountains and picturesque islands. It is accessible by boat from Laem Sak. The trip takes 10 to 15 minutes. In the cave, there are primitive paintings featuring men, animals and geometric symbols including stalactite and stalagmite formations. It is assumed that the paintings may have been painted after those of Tham Phi Hua To.

Mu Ko Hong is a group of limestone islands including Ko Lao or Ko Sa Ka, Ko Lao Riam, Ko Pakka and Ko Lao La Ding. Most of them are limestone islands with fine beaches, coral reefs in both deep and shallow water, and various kinds of fish. Ko Hong or Ko Lao Li Pe is the biggest island in the south. There is a 400-metre hiking trail around the island. This area is also suitable for sea-canoeing. Mu Ko Hong is located at the edge of the Than Bok Khorani National Park, and is accessible by boat from Ao Nang. The trip takes about an hour. The park charges 200 baht for an entrance fee and 20 baht for camping on the island.

Tha Pom-Khlong Song Nam





Wat Khlong Thom Museum

This local museum in a temple compound is located 1 km. from Khlong Thom District Office, between Km. 71 and Km. 72 of Highway No. 4. The museum features various kinds of artefacts that were discovered during the excavations within an archaeological site called "Khuan Luk Pat" or "a mound of beads" behind the temple. Other discoveries include stone tools, earthen ornaments in the shape of animals, and the beads are about 5,000 years old.

Namtok Hin Phoeng

This waterfall is situated 25 km. from Khlong Thom District. Drive along Highway No. 4 (Krabi-Trang), and turn left for 8 km. at Khlong Phon Market. On arrival at the lower basin, visitors must walk along the edge of a mountain for 400 metres to see the waterfall on a steep cliff.

Namtok Ron Khlong Thom

These hot springs are steaming at Ban Bang Khram. Travel some 45 km. from town to Amphoe Khlong Thom, then take Sukhaphiban 2 Road for 12 km. The area is full of hot springs in a shady forest. The temperature is warm at 40-50 degrees Celsius. The hot springs and cool streams converge on a slope to form lovely cascades with warm water. Admission is 10 baht per person.

Khao Pra-Bang Khram Wildlife Sanctuary

At Ban Bang Tiao, 18 km. from Amphoe Khlong Thom, there is a 2.7 km. nature trail through a lowland forest with the Emerald Pool and a variety of natural habitats. The forest is home to rare birds like Gurney's Pitta, Rufous-coloured Kingfisher and Black Hornbill, and various kinds of plants. Visitors are allowed to stay overnight but they have to bring their own tents.

Ko Lanta

Ko Lanta consists of two adjacent islands: Ko Lanta Yai and Ko Lanta Noi. Ko Lanta Yai is full of tourist facilities while Ko Lanta Noi is the location of the district office. Most of the beaches on Ko Lanta Yai lie in the west and offer a wide range of accommodation. These beaches include Kho Kwang, Khlong Dao, Phra Ae, Khlong Khong, Khlong Nin and Ba Kan Tiang, all can be reached by road. Sala Dan Pier in the north is where tour operators, shops and banks are situated. At the south end of the island is the headquarters of Mu Ko Lanta National Park of which has a camp ground and beautiful views. Travelling to the east of the island, visitors can see an old community of Ko Lanta and a sea gypsy village. Some guesthouses are available. Motorbikes can be rented at Sala Dan to explore the island. The peak season lasts from November to April.

Getting to Ko Lanta, visitors can take air-conditioned vans from Krabi Town. The van boards a motor-raft at Ban Hua Hin and then another raft at Ko Lanta Noi. The trip takes 2 hours. To return, the vans depart from Sala Dan (on Ko Lanta Yai) at 7 a.m. and 12 noon. For more information, contact *Krabi Lanta Tour*

Tel. 0 7562 2792. Visitors can also take the boats from Chao Fa Pier (available from November to May). The trip takes 2 hours. Tel. 0 7563 0470-2 *Royal Fern Co.,Ltd.* operates boat services to Krabi via Ko Cham (or Ko Jum) and to Ko Ngai, Ko Rok and Ko Kradan. Tel. 0 7568 4163. 0 1719 4811

Mu Ko Lanta National Park

The park has an office at the south end of Ko Lanta Yai. The park covers an area of 152 sq. km. and occupies many islands including parts of Ko Lanta Yai, Ko Lanta Noi, Ko Ta Leng Beng, Ko Ha, Ko Rok, and Ko Ngai. Camping is allowed near the park office with advance notice. Ko Rok also provides tents for tourists. Please contact Mu Ko Lanta National Park, No.5, Tambon Ko Lanta Yai, Amphoe Ko Lanta, Krabi 81150, Tel. 0 7562 9018-9.

Ko Talabeng is a limestone island, similar to Ko Phi Phi Le, and blessed with small lovely beaches. During low tide, the cave is clearly visible. Swallows can be seen on the island.

Ko Rok Comprises two islands: Ko Rok Nai and Ko Rok Nok. Ko Rok Nai is an island consisting of steep cliffs, superb beaches and unspoiled coral reefs. Ko Rok Nok has similar features, while Hat Thalu and Ao Man Sai are situated at the end of the island. Tourists can contact tour operators, resorts and bungalows on Ko Lanta Yai for an excursion to Ko Rok by speedboat. The trip by long-tail boat is not recommended.

Ko Ngai or Ko Hai is a small island that has a long sandy beach in the east and unspoiled coral reefs in shallow water at the beachfront. The island is accessible by taking a ferry and a chartered boat from Pak Meng Pier, Trang province.

Hin Daeng is a rock that poses a hazard to ships on the outer edge of the Andaman Sea. With a dazzling array of coral reefs, it is a great diving spot.

Ko Ha is an archipelago of five islands. Ko Ha Yai is where coral reefs are found in shallow water.

Interesting Activities

Canoeing

One of several ecotourism activities available in Krabi is sea-canoeing, and there are few better ways to enjoy the spectacular scenery than by drifting leisurely amongst the limestone cliffs. This is perhaps the best way to explore Krabi's countless inlets and deserted beaches, allowing travellers to discover the true magic of the area at their own pace.

Kayaking

Kayaking is available in the waters off Krabi and Phang-nga provinces, which boast some of the most spectacular seascapes and marine life anywhere. The sport is accessible to beginners and veterans alike, since operators offer training at the start of the trip. The sea-kayaking centre is at Ao Nang, which blends

Ko Rok Nai Ko Ngai





Canoeing

the rugged appeal of rocky outcrops with the serene beauty of beaches and crystal-clear water. Off its shore lie limestone outcrops honeycombed with caves and hollows and fringed by mangrove forests. Canoe and kayak rentals are available at many of the guesthouses in the Ao Nang area, and guides are also available to lead you through the myriad of small, deserted islands.

Snorkelling & Diving

Dive shops provide mask, snorkel and fins for hire at around 150 baht a set per day. You will probably have to pay a deposit of around 500 baht. They also offer you dive trips and advice about some of the most spectacular destinations in Southern Thailand.

Biking

Mountain bikes can be found around Ao Nang. The terrain is spectacular and this is a great and healthy way to take in the most captivating scenery.

Rock Climbing

Every year thousands of climbers come to Krabi specifically to challenge themselves on the famous limestone karsts, and most agree it's well worth the trip. There are over 150 bolted routes, concentrated primarily on the Phranang peninsula, between Hat Tham Phranang and Hat Rai Le. These routes are typically in the mid-to-high difficulty range, with numerous overhangs, and sheer limestone faces. However, there are also several beginner

climbs, so that even the novice climber can experience the thrill of climbing. Equipment rentals, instruction, and guides are all available.


Excursions

Travel shops in Ao Nang sell island tour tickets which pool strangers into one boat. This has made two daytrips very affordable. The Tham Phra Nang and Ko Poda daytrip costs about 200 baht per person, and the Ko Hong daytrip costs 250 baht per person. The price usually includes snorkel, mask, lunch of fried rice, water and fruit. Each boat leaves around 9 a.m. and returns about 4 p.m. Booking is available at most bungalows and at travel counters. The Ko Poda group of islands is recommended with a stay at Ko Kai, to relax, snorkel and sunbathe. At low tide on Ko Kai a powdery white land bridge forms linking three islands. The Phi Phi daytrip by boat leaves Ao Nang at 9 a.m. daily and returns at 5 p.m. A roundtrip ticket costs around 700 baht including a simple lunch, touring the Viking Cave and snorkelling in Maya Bay. The Khlong Thom Hot Springs and Forest Hiking costs about 500 baht per person.

The Ao Luek daytrip to visit waterfalls and caves costs around 500 baht. Please note that the prices may vary slightly between travel agents.

How To Get There By Car

Rock Climbing





Route A: Drive along Highway No. 4, passing Phetchaburi, Prachuap Khiri Khan, Chumphon, Ranong, Phang-nga, to Krabi. The distance is 946 km. from Bangkok.

Route B: Drive along Highway No. 4 and turn into Highway No. 41 at Chumphon via Lang Suan and Phunphin, Surat Thani. Continue driving along Highways No. 401 via Ban Ta Khun, No. 415 and No. 4 via Ao Luek to Krabi. This route is 814 km. from Bangkok.

By Bus

Air-conditioned buses depart from Bangkok's Southern Bus Terminal to Krabi every day. The journey takes 12 hours. For more information, contact Tel. 0 2435 1199. Lignite Tour (Tel. 0 2884 5767) also operates daily bus services to Krabi.

By Rail

There is no direct train from Bangkok to Krabi. Visitors may take a train from Bangkok Railway Station to Surat Thani and then take a bus or a taxi to Krabi. For more information, contact Tel. 0 2220 4334 or Hotline 1690 Website: www.railway.co.th

By Air

Thai Airways operates daily flights to Krabi. Tel. 1566, 0 2280 0060, 0 2628 2000 (Bangkok Office) or 0 7563 6543 (Krabi Office) or visit www.thaiairways.com

P.B. Air also flies to Krabi. For more information, Tel. 0 2261 0220 (Bangkok Office), 0 7569 1942 (Krabi Office) or visit

www.pbair.com.

Phuket Airlines also flies between Bangkok and Krabi. Tel. 0 2679 8999 or visit www.phuketairlines.com.

Travel Around Krabi

Getting around the town is very convenient by local taxi (tuk tuk). Some attractions like Hat Noppharat Thara, Susan Hoi, Ao Nang, Wat Tham Suea, Namtok Huai To, and Ao Luek can be reached by local mini-bus (Song Thaeo). The mini-buses depart from Vogue Department Store on Maharat Road in Krabi Town. Trips to other attractions can be made by taxi and rental car.

Travel To Neighbouring Provinces

There are bus services from Krabi Bus Terminal (Tel. 0 7561 1804) to several provinces such as Phuket, Phang-nga, Surat Thani, Nakhon Si Thammarat, Trang, Phatthalung, Songkhla (Hat Yai), Satun and Ranong.

Events & Festivals

Krabi Boek Fa Andaman Festival

The festival is held annually to inaugurate the province's tourist season. The festival features parades, local products contests, sea kayak competitions and boat races.

Loi Ruea Chao Le Festival

This is a rare sea gypsy festival on Ko Lanta. The festival is held annually, on the full moon day in the sixth and the eleventh

months of the lunar calendar. The sea gypsies on Ko Lanta and from neighbouring areas will gather at the beach near Ban Sala Dan to float boats in the sea in order to bring good luck. The *Rong Ngeng*, a typical southern dance, as well as traditional music, will be performed around the boats.

Souvenirs

Bird cages and mats made from *Toei Panan* (pandanus trees) are sold in shops on Uttarakit Road in Krabi Town. Preserved seafood products such as shrimp paste, dried fish and shrimp, and Shogun oranges are also available. Shops in most tourist areas sell batik with various designs and colours.



Ko Lanta Yai





TOURISM AUTHORITY OF THAILAND

HEAD OFFICE

Tourism Authority of Thailand 1600 New Phetchaburi Road, Makkasan, Ratchathewi, Bangkok 10400 THAILAND Tel: 66 2250 5500 (120 automatic lines) Fax: 66 2250 5511

http://www.tourismthailand.org E-mail Address: center@tat.or.th

OVERSEAS OFFICES ASIA & PACIFIC KUALA LUMPUR

Tourism Authority of Thailand Suite 22.01, Level 22nd Fl., Menara Citibank, 165, Jalan Ampang, 50450 Kuala Lumpur, MALAYSIA

Tel: (60 3) 216 23480 Fax: (60 3) 216 23486

E-mail Address : sawatdi@po.jaring.my, tatkul@tat.or.th

Areas of Responsibility : Malaysia and Brunei Darussalam

SINGAPORE

Tourism Authority of Thailand c/o Royal Thai Embassy 370 Orchard Rd., SINGAPORE 238870

Tel: (656) 235 7901 Fax: (656) 733 5653

E-mail Address: tatsin@singnet.com.sg, tatsin@tat.or.th

Areas of Responsibility: Singapore, Indonesia and The Philippines

HONG KONG

Tourism Authority of Thailand Room 1901 Jardine House, 1 Connaught Place, Central, HONG KONG Tel: (852) 2868 0732, 2868 0854 Fax: (852) 2868 4585, 2868 0428 E-mail Address: tathkg@pacific.net.hk, tathkg@tat.or.th Areas of Responsibility: Hong Kong, and Macau

BELLING

Tourism Authority of Thailand Room 902, Office Tower E1, Oriental Plaza, No.1 East Chang An Avenue, Dong Cheng District, Beijing, 100738 CHINA Tel: (86 10) 8518 3526-29

Tel: (86 10) 8518 3526-2 Fax: (86 10) 8518 3530

E-mail Address: tatbjs@tat.or.th, tatbjs@sohu.com

Areas of Responsibility: People's Republic of China (except Hong Kong SAR, Macau SAR and Taiwan) and Mongolia

TAIPEI

Thailand Tourism Division
13th Fl., Boss Tower, No 111 Sung Chiang
Rd. (Near Nanking East Road Junction)
Taipei 104, TAIWAN
Tel: (886 2) 2502 1600
Eas: (886 2) 2502 1603
E-mail Address: tattpe@ms3.hinet.net,

tattpe@tat.or.th Area of Responsibility : Taiwan

токуо

Tourism Authority of Thailand Yurakucho Denki Building, South Tower 2nd Fl., Room 259, 1-7-1 Yurakucho Chiyoda-ku, Tokyo 100-0006, JAPAN Tel: (81 3) 3218 0337, 3218 0355 Fax: (81 3) 3218 0655 E-mail Address: tattky@tattky.com, tattky@tat.or.th

Areas of Responsibility : Northern Area of Honshu Island: Tohoku, Kanto and Hokkaido Island

OSAKA

Tourism Authority of Thailand Technoble Yotsubashi Bldg., 3rd Fl., 1-6-8 Kitahorie, Nishi-ku, Osaka 550-0014 JAPAN

Tel: (81 6) 6543 6654, 6543 6655 Fax: (81 6) 6543 6660

E-mail Address: info@tatosa.com, tatosa@tat.or.th

Areas of Responsibility : Southern Area of Honshu Island: Kinki, Chugoku and Chubu

FUKUOKA

Tourism Authority of Thailand EL Gala Bldg. 6th Fl., 1-4-2, Tenjin, Chuo-ku, Fukuoka 810-0001 JAPAN Tel: (81 92) 725 8808 Fax: (81 92) 735 4434 E-mail Address: tatfuk@tatfuk.com, tatfuk@tat.or.th Areas of Responsibility: Kyushu Island,

Shikoku Island and Okinawa

SECTI

Tourism Authority of Thailand Coryo Daeyungak Center Building Rm. No.604, 6th Fl., 25-5, 1-Ka, Chungmu-Ro, Chung-Ku, Scoul 100-706, KOREA Tel: (82 2) 779 5417, 779 5418, 771 9650 Fax: (82 2) 779 5419 E-mail Address: info@tatsel.or.kr, tatsel@tat.or.kh

Area of Responsibility: Republic of Korea

NEW DELHI

Tourism Authority of Thailand Royal Thai Embassy 56-N, Nyaya Marg, Chanakyapuri, New Delhi, INDIA 110021 Tel: (91 11) 2410 5408-9 Fax: (91 11) 5166 3570 E-mail Address: tat@thaiemb.org.in, tatdel@tat.or.th

Areas of Responsibility : India, Bangladesh, Sri Lanka, Pakistan and Nepal

SYDNEY

Tourism Authority of Thailand
2nd Fl., 75 Pitt Street,
Sydney, NSW 2000 AUSTRALIA
Tel: (61 2) 9247 7549
Fax: (61 2) 9251 2465
E-mail Address: info@thailand.net.au,
tatsyd@tat.or.th

Areas of Responsibility : Australia, New Zealand and the South Pacific

Tourism Authority of Thailand

London SW1Y 6EE, UK

Tel: (44 207) 925 2511

EUROPE

LONDON

Fax: (44 207) 925 2512
E-mail Address: info@thaismile.co.uk,
tatuk@tat.or.th
Areas of Responsibility: United Kingdom,
Ireland, South Africa, Iran, Iraq, Jordan,
Labrago, Swiic and the Middla Fect.

Ireland, South Africa, Iran, Iraq, Jordan, Lebanon, Syria and the Middle East: Bahrain, Kuwait, Oman, Qatar, Saudi Arabia, U.A.E.

3rd Fl., Brook House, 98-99 Jermyn Street,

FRANKFURT

Thailandisches Fremdenverkehrsamt Bethmann Str.58, D-60311 Frankfurt/M., GERMANY

Tel: (49 69) 138 139 0 Fax: (49 69) 138 139 50

E-mail Address: info@thailandtourismus. de. tatfra@tat.or.th

Areas of Responsibility: Germany, Austria, Slovenia, Croatia, Switzerland, Liechtenstein, Romania, Yugoslavia, Bulgaria, Moldova, Macedonia, Albania, Czech Republic, Slovakia, Poland, Hungary and Bosnia-Herzegovina

PARIS

Office National du Tourisme de Thailande 90, Avenue des Champs-Elysees, 75008 Paris, FRANCE

Tel: (33 1) 5353 4700 Fax: (33 1) 4563 7888

E-mail Address: tatpar@wanadoo.fr, tatpar@tat.or.th

Areas of Responsibility : France, Belgium, Luxembourg and The Netherlands

ROME

Ente Nazionale per il Turismo Thailandese Via Barberini 68, 4th Fl., 00187 Roma, ITALY

Tel: (39 06) 420 14422, 420 14426 Fax: (39 06) 487 3500

E-mail Address : tat.rome@iol.it, tatrome@

Areas of Responsibility: Italy, Spain, Greece, Portugal, Israel, Egypt, Turkey and Cyprus

STOCKHOLM

Tourism Authority of Thailand
Drottninggatan 33 GF,
111 51 Stockholm, SWEDEN
Tel: (46 8) 700 56 90
Fax: (46 8) 700 56 99
E-mail Address: info@tourismthailand.se

E-mail Address: info@tourismthailand.se Areas of Responsibility: Sweden, Norway, Denmark, Finland, Iceland, Russia, Belarus, Ukraine, Georgia, Armenia, Azerbaijan, Kazakhstan, Uzbekistan, Turkmenistan, Tajikistan, Kyrgyzstan, Estonia, Latvia and Lithuania

THE AMERICAS

LOS ANGELES

Tourism Authority of Thailand 611 North Larchmont Boulevard, 1st Fl., Los Angeles, CA 90004, U.S.A. Tel: (1 323) 461 9814

Fax: (1 323) 461 9834

E-mail Address : tatla@ix.netcom.com.

tatla@tat or th

Areas of Responsibility: Alaska, Arizona, California, Colorado, Hawaii, Idaho, Kansas, Montana, Nebraska, Nevada, New Mexico, North Dakota, Oklahoma, Oregon, South Dakota, Texas, Utah, Washington, Wyoming, Guam Island and all Central and South American countries

Tourism Authority of Thailand 61 Broadway, Suite 2810 New York, NY 10006

Tel: (1 212) 432 0433 Fax: (1 212) 269 2588

E-mail Address: info@tatny.com, tatny@

tat.or.th

Areas of Responsibility: Alabama, Arkansas, Connecticut, Delaware, Florida, Georgia, Illinois, Indiana, Iowa, Kentucky, Louisiana, Maine, Maryland, Massachusetts, Michigan, Minnesota, Mississippi, Missouri, New York, New Hampshire, New Jersey, North Carolina, Ohio, Pennsylvania, Rhode Island, South Carolina, Tennessee, Vermont, Virginia, Washington D.C., West Virginia, Wisconsin, Puerto Rico, the Bahamas and Canada

LOCAL OFFICES

North

TAT Northern Office: Region 1

105/1 Chiang Mai-Lamphun Rd., Amphoe Mueang, Chiang Mai 50000 Tel: 66 5324 8604, 66 5324 8607, 66 5324 1466 Fax: 66 5324 8605 E-mail Address: tatchmai@tat.or.th

Areas of Responsibility: Chiang Mai, Lamphun, Lampang and Mae Hong Son

TAT Northern Office: Region 2

448/16 Singhakhlai Rd., Amphoe Mueang, Chiang Rai 57000 Tel: 66 5371 7433, 66 5374 4674-5 Fax: 66 5371 7434 E-mail Address: tatchrai@tat.or.th Areas of Responsibility: Chiang Rai, Phayao, Phrae and Nan

TAT Northern Office: Region 3

209/7-8 Surasi Trade Centre,, Boromtrailokanat Rd., Amphoe Mueang, Phitsanulok

Tel: 66 5525 2742-3, 66 5525 9907 Fax: 66 5523 1063

E-mail Address: tatphlok@tat.or.th Areas of Responsibility: Phitsanulok, Phetchabun, Sukhothai and Uttaradit

TAT Northern Office: Region 4

193 Taksin Rd., Tambon Nong Luang,

Amphoe Mueang, Tak 63000 Tel: 66 5551 4341-3

Fax: 66 5551 4344

E-mail Address : tattak@tat.or.th Areas of Responsibility: Tak, Phichit and Kamphaeng Phet

Central Region

TAT Central Region Office: Region 1

Saengchuto Rd., Tambon Ban Nuea, Amphoe Mueang, Kanchanaburi 71000 Tel: 66 3451 1200, 66 3451 2500, 66 3462 3691 Fax: 66 3451 1200 E-mail Address: tatkan@tat.or.th Areas of Responsibility: Kanchanburi, Nakhon Pathom, Samut Sakhon and Samut Songkhram

TAT Central Region Office: Region 2

500/51 Phetchakasem Rd., Cha-am, Phetchaburi 76120 Tel: 66 3247 1005-6 Fax: 66 3247 1502 E-mail Address: tatphet@tat.or.th Areas of Responsibility: Phetchaburi (Cha-am), Ratchaburi and Prachuap Khiri Khan

TAT Central Region Office: Region 3

609 Mu 10 Tamnak Rd., Bang Lamung, Chon Buri 20260 Tel: 66 3842 8750, 66 3842 7667 Fax: 66 3842 9113 E-mail Address: tatchon@tat.or.th Areas of Responsibility: Chon Buri (Pattaya) and Samut Prakan

TAT Central Region Office: Region 4

153/4 Sukhumvit Rd., Amphoe Mueang, Rayong 21000 Tel: 66 3865 5420-1, 66 3866 4585 Fax: 66 3865 5422 E-mail Address: tatryong@tat.or.th Areas of Responsibility: Rayong and Chanthaburi

TAT Central Region Office: Region 5

100 Mu 1 Trat-Laem Ngop Rd., Tambon Laem Ngop, Amphoe Laem Ngop, Trat 23120 Tel: 66 3959 7259-60 Fax: 66 3959 7255 E-mail Address : tattrat@tat.or.th Areas of Responsibility: Trat and its islands

TAT Central Region Office: Region 6

108/22 Mu 4, Tambon Pratu Chai, Amphoe Phra Nakhon Si Ayutthaya, Phra Nakhon Si Avutthava 13000 Tel: 66 3524 6076-7 Fax: 66 3524 6078 E-mail Address: tatyutya@tat.or.th Areas of Responsibility: Phra Nakhon Si Ayutthaya, Saraburi, Ang Thong, Suphan Buri, Pathum Thani and Nonthaburi

TAT Central Region Office: Region 7

Rop Wat Phrathat Rd., Amphoe Mueang, Lop Buri 15000

Tel: 66 3642 2768-9

Fax: 66 3642 4089 E-mail Address: tatlobri@tat.or.th Areas of Responsibility : Lop Buri, Nakhon

Sawan, Uthai Thani, Chai Nat and Sing Buri

TAT Central Region Office: Region 8

182/88 Mu 1 Suwannason Rd., Amphoe Mueang, Nakhon Nayok 26000 Tel: 66 3731 2282, 66 3731 2284 Fax: 66 3731 2286 E-mail Address: tatnayok@tat.or.th

Areas of Responsibility: Nakhon Nayok, Sa Kaeo, Prachin Buri and Chachoengsao

Northeast

TAT Northeastern Office: Region 1

2102-2104 Mittraphap Rd., Amphoe Mueang, Nakhon Ratchasima 30000 Tel: 66 4421 3666, 66 4421 3030 Fax: 66 4421 3667 E-mail Address : tatsima@tat.or.th Areas of Responsibility: Nakhon Ratcha-

sima, Surin, Buri Ram and Chaiyaphum TAT Northeastern Office: Region 2

264/1 Khuean Thani Rd., Amphoe Mueang, Ubon Ratchathani 34000 Tel: 66 4524 3770, 66 4525 0714 Fax: 66 4524 3771 E-mail Address: tatubon@tat.or.th Areas of Responsibility: Ubon Ratchathani, Amnat Charoen, Si Sa Ket and Yasothon

TAT Northeastern Office: Region 3

15/5 Pracha Samoson Rd., Amphoe Mueang, Khon Kaen 40000 Tel: 66 4324 4498-9 Fax: 66 4324 4497 E-mail Address: tatkhkn@tat.or.th Areas of Responsibility : Khon Kaen, Roi Et, Maha Sarakham and Kalasin

TAT Northeastern Office: Region 4 184/1 Sunthon Wichit Rd., Amphoe

Mueang, Nakhon Phanom 48000 Tel: 66 4251 3490-1 Fax: 66 4251 3492 E-mail Address: tatphnom@tat.or.th Areas of Responsibility: Nakhon Phanom, Sakon Nakhon and Mukdahan

TAT Northeastern Office: Region 5 16/5 Mukmontri Rd., Amphoe Mueang,

Udon Thani 41000 Tel: 66 4232 5406-7 Fax: 66 4232 5408 E-mail Address: tatudon@tat.or.th Areas of Responsibility: Udon Thani. Nong Khai, Nong Bua Lamphu and Loei

TAT Southern Office: Region 1

1/1 Soi 2 Niphat Uthit 3 Rd., Amphoe Hat Yai, Songkhla 90110 Tel: 66 7424 3747, 66 7423 8518, 66 7423 1055 Fax: 66 7424 5986 E-mail Address: tatsgkhl@tat.or.th Areas of Responsibility: Songkhla (Hat Yai) and Satun

TAT Southern Office: Region 2

Sanam Namueang, Ratchadamnoen Rd., Amphoe Mueang, Nakhon Si Thammarat

Tel: 66 7534 6515-6

Fax: 66 7534 6517

E-mail Address: tatnksri@tat.or.th Areas of Responsibility: Nakhon Si Thammarat, Trang and Phatthalung

TAT Southern Office: Region 3

102/3 Mu 2 Narathiwat-Takbai Rd., Tambon Kaluwo Nuea, Amphoe Mueang, Narathiwat 96000 Tel: 66 7352 2413, 66 7351 6144, 66 7352 2411

Fax: 66 7352 2412

E-mail Address: tatnara@tat.or.th Areas of Responsibility: Narathiwat, Yala

and Pattani

TAT Southern Office: Region 4

73-75 Phuket Rd., Amphoe Mueang, Phuket 83000 Tel: 66 7621 2213, 66 7621 1036, 66 7621 7138 Fax: 66 7621 3582 E-mail Address: tatphket@tat.or.th

Areas of Responsibility: Phuket, Phangnga and Krabi

TAT Southern Office: Region 5

5 Talat Mai Rd., Amphoe Mueang, Surat Thani 84000 Tel: 66 7728 8817-9 Fax: 66 7728 2828 E-mail Address: tatsurat@tat.or.th Areas of Responsibility: Surat Thani, Chumphon and Ranong